

Journal of Geography, Environment and Earth Science International

16(4): 1-24, 2018; Article no.JGEESI.43229 ISSN: 2454-7352

Threats and Opportunities of Ecosystem Services: A Geographical Study of Purbasthali Oxbow Lake

Mehedi Hasan Mandal^{1*}, Giyasuddin Siddique^{1#} and Arindam Roy¹

¹Department of Geography, The University of Burdwan, West Bengal-713104, India.

Authors' contributions

This work was carried out in collaboration with all three authors. The authors read and approved the final manuscript.

Article Information

DOI: 10.9734/JGEESI/2018/43229 <u>Editor(s):</u> (1) Anthony R. Lupo, Professor, Department of Soil, Environmental and Atmospheric Science, University of Missouri, Columbia, USA. <u>Reviewers:</u> (1) John C. Thomas, University of Michigan, USA. (2) Moitree Taran, Tripura University, India. Complete Peer review History: <u>http://www.sciencedomain.org/review-history/25853</u>

Original Research Article

Received 28th May 2018 Accepted 6th August 2018 Published 11th August 2018

ABSTRACT

Natural wetlands are most productive and most threatened ecosystems on the Earth's surface. They provide various ecosystem services beneficial for the local environment and economy. The Purbasthali Oxbow Lake, a palaeochannel of the Bhagirathi, is considered as the case for investigation. This paper attempts to examine the instrumental forces responsible for the deterioration of the ecosystem and the possible measures to be adopted for sustainable utilisation of the ecosystem services by using SWOT analysis. Reduction of surface area and increasing turbid zones has been identified by GIS environment. Ecosystem services like flood control, groundwater recharge, the habitat of biota along with the direct use of the oxbow lake by nearby people in eleven ways have been identified. Human intervention in forms of agricultural expansion, the establishment of brick kilns, illegal trapping and hunting of birds pose serious threats to the health of the lake ecosystem. Present Strength and Weakness and probable Opportunities and Threats associated with the ecosystem services have been identified and sustainable alternatives have been formulated for future development of the area. It can be concluded that despite the various threats posed by the human population, the wetland still has the potentialities to extend various future benefits to the nearby social groups.

^{*}Corresponding author: E-mail: hasanmhm86@gmail.com; # Professor

Keywords: Ecosystem services; palaeochannel; sustainable utilization; SWOT analysis; wetland.

1. INTRODUCTION

Wetlands are the transitional zones between terrestrial and aquatic ecosystems [1] where water plays prime role to shape the environment and the allied plant and animal life [2] and it has been estimated to cover from 5.3 million km² [3] to 12.8 million km² [4] on the Earth's surface. They offer several ecosystem services i.e. the natural assets [5] produced by the environment and utilized by the human society [6,7,8,9,10] and provide natural habitat for a number of unique communities of diverse flora and fauna such as birds, amphibians, mammals. fish. insects etc [11,12,13] especially to rare, endangered and threatened species [14,15]. Thus wetlands are often considered as 'Ecological Hotspot' [16,17] or 'Biological Supermarkets' [18,19] of the earth.

The wetlands, in spite of the high value of ecosystem services, have been degraded, reclaimed and filled in to support agriculture, urbanization. industrialization and other development works throughout the world [20,21]. As a result, almost half of the global wetlands have been lost in the last century [22,6] and many of the remaining wetlands are facing degradation due to anthropogenic interferences [23,24]. Notwithstanding various international agreements and national policies, area and status of wetlands continue to decline [25,26,27]. Till the early 1970s, wetlands have been remained unacknowledged, discarded and ignored as ecosystems [28]. For ages, its ecological services are often undervalued [25] and they have been viewed as valueless wastelands associated with disease, difficulty and danger [29]. It is also believed that wetlands may be reclaimed to fulfill various human needs. Development has eliminated coastal wetlands at a rate of 1% per year [30] whereas, inland wetlands are disappearing at a faster rate than coastal ones [31]. Protection and restoration of wetlands are essential for future sustainability as the wetlands could be an effective agent to mitigate global climate change and supply clean water and food to feed the increasing world population [1] Encroachment to wetland habitat, unsustainable harvesting of resources, industrial pollution, poisoning, agricultural runoff and siltation as well as introduction of invasive plants and weeds often put wetland biodiversity in danger [32,33,34].

Freshwater wetlands of India support almost 20% of her biological diversity [35]. West Bengal is endowed with very bio-diverse wetlands in India [36]. The wetlands of lower the Gangetic plain, including the present Purbasthali wetland, are facing serious threats of conversion, areal reduction and degradation in quality and quantity of water in consequence of development works [37]. A number of wetlands of the region are now under increasing anthropogenic stresses though they have been declared as wetland sanctuaries [38]. This work is an attempt to examine the types of ecosystem services granted by the Purbashali wetland and to probe into the ways the human interventions have become a serious threat to this aquatic ecosystem. The SWOT model has been adopted to test the significances of the mitigation strategies suitable for future development of this wetland and the human communities living around it.

2. MATERIALS AND METHODS

2.1 The Area under Study

The Purbasathali wetland (locally known as Chupi Beel), is situated in the moribund tract of the deltaic region [39] at the boundary between Nadia and Purba Barddhaman Districts of West Bengal (23º25'54"N to 23º 27'54" N and 88º19'45" E to 88º21'54" E) covering a total water area of 2.19 km² (2017). Morphologically, the 'inland wetland' is an abandoned channel (geographically termed as oxbow lake due to its crescent shape) of the River Bhagirathi on its right bank. This Gangetic Alluvial Plain wetland [40] is considered as 'Permanent Freshwater Lake' ('O' category) [41]. This 'open-type' lake is still connected with the River Bhagirathi at its southern portion through a narrow channel that allows free mixing of stagnant and flowing water. Thus the lake has acquired the characteristics of both lacustrine and riverine ecosystems [42].

2.2 Methods and Techniques

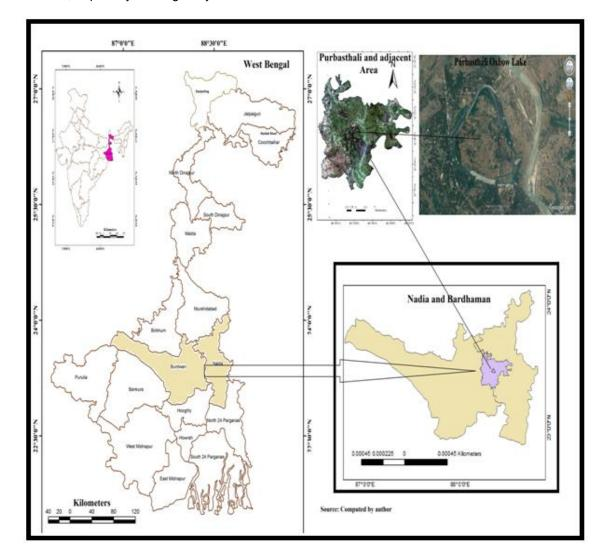
Both Primary and Secondary data have been used to fulfill the objectives. A brief account of biota has been enlisted from the West Bengal

Biodiversity Board. In order to assess the health of the wetland and its impact on the biodiversity, special attention has been paid to the avifauna of the lake as bird's population is considered as a sensitive bioindicator of the health of both terrestrial and aquatic ecosystem [43,44,45,46, 47] and avifaunal density helps to understand the abundance of various species of other organisms [48]. Detailed information on avifaunal community regarding order, family, species and population (Year: 2013, 2014, 2016, 2017 and 2018) have been collected from The Junglees, a Non-Government Organization that has chronologically monitored and recorded the avifauna, especially the migratory birds over the

years. The authors have actively participated in bird counting through Point Count method with the team of The *Junglees* in January 2017 and 2018. In addition, various journals and research articles have intensively been reviewed to justify the context of the study.

Relative Diversity Index (RDi) has been calculated to assess the species richness in accordance with the order and family of the birds using the formula [49]:

RDi = (Number of bird species in a family/Total number of species) × 100



Map 1. The study area

SOI toposheet No.79A (scale 1:250000) of 1927, 79A /6 (scale 1:50000) of 1968 and US Army Corps of Engineers' toposheet (NF45-2 series U502, scale 1:250000) of 1954 and Landsat 5-MSS (resolution 80m) of 1978, Landsat 5- MSS (resolution 70m) of 1980, Landsat 5- TM (resolution 30m) of 1989 and Landsat 5- TM (resolution 30m) of 1991 have been used to identify the shifting of Bhagirathi River and formation of the Purbasthali wetland during 1927 to 1991. In addition, Landsat 5- TM (30m resolution) of 1991, Landsat 5- TM (30m resolution) of 2000 and Landsat 7 OLI (30m resolution) of 2017 have been used to calculate the areal shrinkage and turbidity zones of the lake during 1991 to 2017.

Normalized Difference Turbidity Index (NDTI) [50] has been computed to show the temporal changes in turbidity with the help of the following formula:

NDTI = (Red band - Green band) / (Red band + Green band)

The result of NDTI has been classified as low (Mean – SD), Moderate (Mean + SD) and High (> Mean + SD) [51] turbidity zones along with their percentage value for analysing the variation of cloudiness of water.

A SWOT model, introduced by Albert Humphrey [52], is instrumental to visualize the strengths and weaknesses of a system as well as the future opportunities and threats [53,54,55]. The SWOT analysis has been done to identify the Strength, Weakness, Opportunities and Threats of the concerned ecosystem of the study unit. SWOT is an abbreviated form of its prime four components: strengths (S), weaknesses (W), opportunities (O) and threats (T) [56,57,58,59]. It is the sum of the internal (Strength and Weakness) and external factors (Opportunities and Threats) [60] for formulating alternative strategies, called strategic factors [61]. The strengths should be used to obtain the opportunities and restrict the harmful effects of future threats by understanding the weaknesses [62]. Hence, the approach proves beneficial for prompting worthy alternatives, useful in grouping key management issues [63].

On contrary, primary data have been acquired through field investigation and direct interaction with the stakeholders during September to February of 2016-17 and 2017-18 with a semistructured questionnaire. Five adjacent villages namely *Indrakpur, Chupi, Kashthashali, Purbasthali* and *Ramchandrapur* have been surveyed and the respondents are chosen by Purposive Random Sampling Techniques (with 10 % sampling) in this context. The detailed identity of the selected villages with the encountered respondent numbers is given below (Table 1).

3. EVOLUTIONARY HISTORY OF THE PURBASTHALI OXBOW LAKE

The Lower Gangetic Plain in West Bengal is characterized with several natural freshwater wetlands due to the low gradient of the region, high discharge during monsoon and meandering nature of the River Bhagirathi [42]. Morphogenetically, the Purbasthali wetland is an oxbow lake of River Bhagirathi. The lake has been formed during 1989-1991 [64] as a consequence of the gradual shifting of the river course coupled with the simultaneous erosionaccretion processes. Historically, the alluvial channel of the River Bhagirathi in the lower Gangetic plain has reorganized its course for several times owing to various causes like an increase in volume of water and sediment load, tectonic movement, anthropogenic interferences etc. [65] and still it has not achieved a stable state. The River is most dynamic and oscillating in between Katwa (confluence point of River Ajoy) and Nabadwip (confluence point of River Jalangi) [39,66]. The construction of the Farakka Barrage has significantly increased the discharge that leads to regaining the energy of the Bhagirathi River that results into rapid bank erosion in the lower stretch of the river [67.68]. The changing volume of discharge has caused the creation of several unstable meander loops of the River [69,70,71], as four oxbow lakes have been shaped at an average time interval of 9-10 years after the post-Farakka phase [66].

The evolutionary history of the Purbasthali oxbow lake may be divided into four consecutive phases [37] (Table 2). During the stipulated period (1927-1991), the River has eroded primarily the left bank at an exponential rate along with infilling of sediments in the right bank that ultimately delinked the meander loop from the course of the River Bhagirathi and the wetland has formed in the right bank (Fig. 1). Thus a lotic ecosystem has been changed into a lentic ecosystem along with the transformation of a dynamic water mass into a static and stagnant water body [37].

4. THE ECOSYSTEM SERVICES OF THE WETLAND

Wetlands not only affect the hydraulics of the river connected to it but serve the economy and culture of the human society in various ways [42, 72]. Despite covering only 6% of the Earth's surface [73,74], wetlands provide 40% of global ecosystem services with universal importance [30]. 'Ecosystem services' incorporate the natural services and benefits of human society, derived from the ecosystems [75,76]. These can broadly be classified into provisioning, regulating, cultural and supporting services [77,78]. Several scholars have identified various ecosystem services of the wetlands that have resulted from multi-faceted physical-biological interactions [79] such as surface water detention, stream maintenance, nutrient transformation, flow (from coastal protection storm waves. erosion and cyclones), shoreline stabilization, regulation of local and global climate, climate change and stability, sustaining unique biota and biodiversity, regulating atmospheric gases, sediment control, water supply and water quality improvement, flood abatement, carbon sequestration, purification of environment,

landscape virtues etc [80,81,82,83,84,85,86,87, 88,89,90,91,92,93]. Wetlands are thus logically termed as 'the Earth's kidneys' [15]. Wetlands play an important role in the global carbon cycle containing about 12% of the global carbon pool, [94,95,96] or 30% of all organic carbon storage [97].

4.1 Flood Mitigation

Freshwater wetlands like oxbow lakes are instrumental in combating flood events [98]. Wetlands are surface depressions that act like a sponge and retain the excess water during wet periods that reduce the frequency and magnitude of floods [78]. The Purbasthali Oxbow Lake traps the excess monsoonal water during rainy season in this part of the deltaic lowland area and reduces the chances of flooding. As a consequence, the average depth of this horseshoe-shaped wetland has increased from 8ft in winter to 12 ft in monsoon [42]. More than 75% respondents from five selected villages have opined that the frequency and magnitude of the floods in the area have been reduced after the formation of the lake (Fig. 2).

Village	Geographical Co-ordinates	C.D. Block	District	No. of Households (2011)	Sample Size (10%)
Indrakpur	23º27′04″N 88º20′43″E	Nabadwip	Nadia	464	47
Kashthashali	23º27′45″ N 88º21′02″E	Purbasthali II	Purba Barddhaman	1032	104
Chupi	23⁰28′11″ N 88⁰20′43″E			1596	160
Purbasthali	23º27′26″ N 88º19′41″E			1040	104
Ramchandrapur	23º25′52″ N 88º21′37″E	Purbasthali I		59	6

 Table 1. Administrative Identity of the selected villages with sample size

Phase	Time Period	Features
Phase-I	1927-1968	Meander loop was almost stable (1927-1954). Bank line shifted eastward at an accelerated rate (1954-1968).
Phase-II	1968-1978	Direction of bank line migration changed to south-eastward. Northern neck was active.
Phase-III	1978-1989	Direction of bank line migration changed southward. Completion of oxbow shaped lake (1980-89). The distance between two necks has been decreased.
Phase-IV	1989-1991	Detachment occurred and the oxbow lake formed.

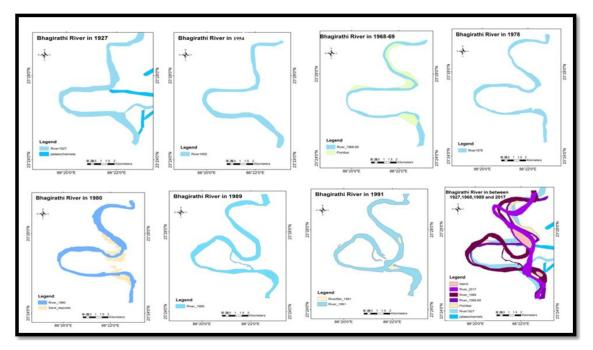


Fig. 1. Different Stages of Formation of Purbasthali Oxbow Lake, 1927-2017

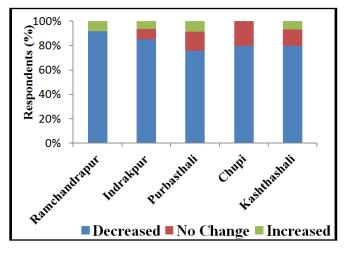


Fig. 2. People's perception of flood events

4.2 Role in Ground Water Recharge

It has been proved that wetlands have the capability of recharging ground water. During inundation of the floodplain wetlands, water moves downwards to the underlying aquifer to recharge the ground [99]. Lohachar, Srirampur, Patuli, Samudragarh, Krishnanagar II and Nabadwip located near the Bhagirathi show variability in depth of groundwater. Among the places, Nabadwip and Krishnanagar II show less fluctuation in ground water during monsoon, premonsoon and post-monsoon seasons (Fig. 3). It

is evident that the Purbasthali Oxbow Lake at *Nabadwip* helps in ground water recharge throughout the year.

4.3 Habitat of Flora and Fauna

Oxbow lakes generally bear a favourable and supportive environment for the growth and sustenance of water and hygrophilous flora, a rich source of biomass that forms the base of the food pyramid of the ecosystem [100]. The connection with the river makes the environment of an oxbow lake suitable for growth of fauna and flora [11,12]. Naturally, the Purbashtali oxbow lake also hosts diverse plant and animal species. Nearly 39 species of flora have been found in the lake and its adjoining areas. Among the floral species, 21 species have been found in bank areas i.e. the zone of human encroachment. Whereas, 9 species have grown in open water and another nine species live in the edge areas. Ganesan and Khan [42] have identified 14 different species of macrophytes and classified them into four categories i.e. free floating, rooted submerged, free submerged and emergent (Table 3). They have also highlighted that abundance of zooplankton species in the Purbasthali Lake is noticeably higher than other wetlands of this region due to the availability of various aquatic plants and relatively clean water.

The lake hosts for 129 species of fauna (Invertebrates 27 species and Vertebrates 102 species). The wetland harbours diverse species of Vertebrate fauna such as avian, amphibian and piscean. The common fish species are Common carp (Cyprinus carpio), Silver carp (Hypopthalmicthys *molitrix*), Grass carp (Ctenopharyngodon idella), Tilapia (Oreochromis mossambica), Catla (Catla catla), Chanda (Chanda ranga,), Magur (Clarius batrachus), Koi (Anabas testudineus) etc. whereas, the common amphibian species found in the wetland are Green pond frog (Rana hexadactyla), Indian bullfrog (Rana tigrina) and South Indian bullfrog (Rana crassa) etc. [42]. The wetland provides natural habitat for resident as well as migratory birds of various species [101,102]. A total number of 74 avian species that belong to 18 families and 9 orders have been identified during the survey in January 2017 (Primary Survey, 2017). Among those avian species, 48.65 % are resident and 51.35% are migratory in nature. More than 60% (61.33%) of the birds live in the water edge areas, 26.67% in open water and only 10.67% have nested in the nearby large trees around the wetland. The common bird species are Lesser Whistling Duck (Dendrocygna javanica), Red Crested Pochard (Netta rufina), Little Grebe (Tachybaptus ruficollis), Little Egrets (Egretta garzetta), Cattle Egret (Bubulcus ibis), Asian Open Billed Stork (Anastomus oscitans), White Breasted Water Hen (Amaurornis phoenicurus), Common Coot (Fulica atra), Indian Pond Heron (Ardeola grayii) and Night Heron (Nycticorax nycticorax) etc. Two vulnerable species and five near-threatened species, as per IUCN's Red Data Book, have been recorded during the survey. Common Pochard and Lesser

Adjutant of Anseriformes Orders are two vulnerable bird species whereas Black Headed lbis of Pelecaniformes Order, Ferruginous Pochard of Anseriformes Order, River Lapwing, Great stone Plover and River Tern of Charadriiformes Order are the near threatened species observed here during the survey.

The calculated Relative Diversity Index shows that the avian species richness is highest for the order Charadriiformes (33.33%) followed by Pelecaniformes (16.67%), Whereas, Anatidae (18.92%) is the most dominant avian family in the study area followed by Charadriidae (14.86%), Ardeidae (12.16%) and Scolopacidae (12.16%) (Table 4).

4.4 Socio-economic Services

Wetlands, along with its ecological services, provide important diverse socio-economic and cultural benefits and services to the human society around the world [103]. Several human communities, especially the rural communities across the world, profoundly depend on wetlands for their daily sustenance by harvesting a variety of natural products [104,105,106,107] and their lifestyle has often been changed with the alteration of the natural body [108]. It plays a vital role in socio-economic development of the people living nearby as a storehouse of resources like fish, shellfish, fodder, fuel wood, thatching materials etc. and a contributor of aesthetics and recreational value [109,110] and thus local people are most dependent on wetland for their sustenance [111,112]. The people dependent on wetland adjacent to five villages namelv. Purbasthali, Kashthashali, Chupi. Indrakpur and Ramchandrapur have used the wetland to satisfy their socio-economic and spiritual needs. Nearly 84% of the respondent households use the lake water for worshipping. followed by irrigation (50.07%). bathing (52.43%), washing of cloths and utensils (43.98%) and cattle bathing (35.83%) (Fig. 4).

On contrary, nearly 35.57% of the households use the water for agriculture and 30.84% use it as a fishing pool. Besides, the lake water is used for cooking (34.41%), jute retting (22.20%) and collection of aquatic plants as fodder (23.07%). Nearly, 35.83% of the people have been engaged in the boat services as boats play a crucial role in transport and communication (especially for the villagers of *Indrakpur* as it is located at the centre and surrounded by water in all sides) and help tourist service in winter (the season of migratory birds).

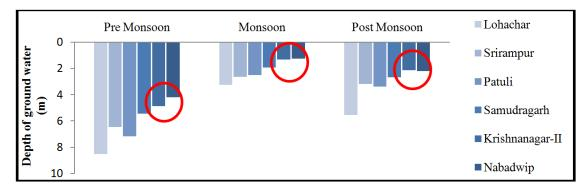


Fig. 3. Fluctuation of depth of ground in different seasons Source: Mandal, 2017

Table 3. List of Macrophytic taxa recorded in Purbasthali Oxbow Lake	rophytic taxa recorded in Pu	Irbasthali Oxbow Lake
--	------------------------------	-----------------------

Categories	Family	Species	
Free Floating	Aroidaea	<i>Pistia</i> sp	
	Lemnaceae	<i>Lemna</i> sp	
		<i>Spirodella</i> sp	
	Onagraceae	Trapa bispinosa	
	Pontederiaceae	Eicchornia crassipes	
	Salviniaceae	Azolla pinnata	
Rooted Submerged	Characeae	Chara branchypus	
	Hydrochorideae	Hydrilla verticillata	
		Vallisneria spiralis	
	Naiadaceae	Potamogeton crispus	
Free Submerged	Ceratophyllaceae	Ceratophyllum demersum	
Emergent	Cyperaceae	Scirpus articulates	
	Typhaceae	Typha angustata	
	Convolvulaceae	Ipomia aquatic	

Source: Ganesan and Khan, 2008

5. INTERRUPTIONS TO THE ECOSYS-TEM SERVICES

The wetlands have been altered and degraded, both in quantity and quality by the interventions of human society throughout the world [113, 107]. Turner [114] has classified the main threats to wetlands into five categories (Fig. 5).

Brinson and Malvarez [115] and Zedler and Kercher [30] have classified the disturbances and alterations of wetlands as follows: (*a*) geomorphic and hydrologic (water diversions and dams, disconnection of floodplains from flood flows, filling, dirking, sedimentation and draining); (*b*) nutrients and contaminants (eutrophication, salinization, loading with toxic materials); (*c*) harvests, extinctions, and invasions (grazing, harvests of plants and animals, exotic species), and (*d*) climate change (global warming, increased storm intensity and frequency).

For the Purbasthali wetland, four types of interventions i.e. agricultural encroachment, pollution, brick kilns and hunting of birds have interrupted the wetland ecosystem.

5.1 Expansion of Agriculture: Shrinkage of the Area under Wetland

Agricultural expansion is the prime cause of reclamation of wetlands that results to areal loss. Agriculture is the prime source of livelihood in the region located in the alluvial tract characterized by fertile alluvial soil capable of producing huge amount of crops [38]. Drainage for agriculture is instrumental to wetland loss, and as of 1985, it was estimated that 26% of the global wetland area had been drained out for intensive agriculture [116].

Order	No. of Family	Rdi	Family	No. of species	Rdi
Podicipediformes	1	5.56	Podicipedidae	1	1.35
Pelecaniformes			Phalacrocoracidae	3	4.05
	3	16.67	Ardeidae	9	12.16
			Threskiornithidae	3	4.05
Ciconformes	1	5.56	Ciconidae	2	2.70
Anseriformes	1	5.56	Anatidae	14	18.92
Gruiformes	1	5.56	Rallidae	5	6.76
Charadriifofmes			Jacanidae	2	2.70
			Charadriidae	11	14.86
	6	33.33	Scolopacidae	9	12.16
			Rostratulidae	1	1.35
			Burhinidae	1	1.35
			Laridae	2	2.70
Passeriformes	2	11.11	Hirundinidae	1	1.35
			Motacillidae	3	4.05
Coraciiformes	1	5.56	Alcedinidae	4	5.41
Accipitriformes	2	11.11	Accipitridae	2	2.70
			Pandionidae	1	1.35
	18			74	

Table 4. Family	v and Species	Richness	of Water	Birds 2	017
	y and opecies		UI Water	Dirus, 2	.017

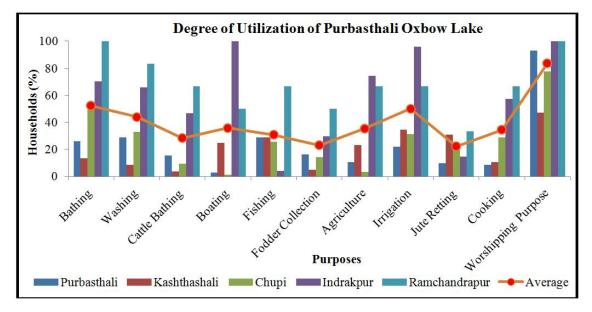


Fig. 4. Utilization of lake water in various purposes

In spite of favourable conditions and potentialities, neither large-scale fishing activities nor any other industries have been developed in the region and maximum share of the nearby population still are engaged in agricultural activity. The agricultural activities have been extended to the bank areas through reclamation and infilling. The bank area is often used as the seedbed, which has caused reduction in the water surface of the wetland. It has been observed that the open water area has been gradually shrank from 3.44 km^2 in 1991 to 2.19 km² in 2017 owing to the expansion of agricultural lands in the study area (Fig. 6).

Das et al. [28] have pointed out that not only by the siltation process, more often the in-filling of wetlands is intentional where there is a conflict in the land-use pattern for various kinds of commercial development and recreation. Direct interaction with the stakeholders has revealed that the villagers of the Indrakpur desired to fill up the lake to extend the agricultural land. Whereas, the people of other four villages desired to keep the lake free. The adjacent people seek to find new fertile land for agriculture and they favour to convert the water area of the wetland into agricultural land. The infilling of the wetland for agricultural extension has accelerated the rate of siltation along with soil erosion, pollution, waste discharge and excessive algal growth that have increased the turbidity (cloudiness) of the water. The magnitude of turbidity has been increased with the increasing amount of total suspended solids in the water. The calculated Normalized Difference Turbidity Index (NDTI) clearly shows a continuous decrease of low turbidity areas (Table 5). On contrary, rise in moderate turbidity zone has attested the increasing rate of siltation that has reduced the depth, the water holding capacity and the navigability (in some parts) of the lake (Fig. 7). Water turbidity has affected the ecosystem as it is composed of inorganic and organic components with high concentrations of viruses, protozoa, and bacteria that have increased the possibility for waterborne diseases [51].

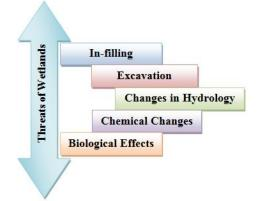


Fig. 5. Threats of wetlands after Turner, 1988

5.2 Pollution

Different types of land use along the bank of the oxbow lake have influenced the water uses as well as the water quality [117]. Wetlands are efficient in trapping pollutants and decomposing the wastes (Das et al. 2010). Recent years have witnessed a growing rate of environmental pollution caused by anthropogenic activities

[100]. As wetlands are the sinks of nutrients and pollutants that accumulate in wetlands, these lead to the deterioration of the quality of water [118]. Ganesan and Khan [42] have found that the water is moderately polluted during the monsoon and pre-monsoon months caused by surface-run-offs and domestic wastes. Now, the ambient water, soil and water quality of the lake have been deteriorated by the various ongoing economic activities that pose threats to the sustainability of the lake and its resources.

Expansion of agriculture in bank areas with increasing use of chemical fertilizer and pesticides washed out from the adjacent cultivated land contaminates the water [29]. Thus, the increment of nutrient content in lake's water leads to eutrophication that often threatens the wetland with allowing aggressive growth of some plants and also has displaced some native species [30]. The excessive algal growth has reduced the navigability of some parts of the lake. The primary survey has revealed that 22.20% households of the surrounding villages use the water for jute retting that has caused further deterioration of the water quality [29]. Draining out of wastewater, disposal of household waste, tourist activities and multipurpose uses of the lake have caused pollution of the lake water. The laboratory analysis of the twenty collected water sample from different points of the lake has recorded the average pH value of 8.9 (average), which is greater than the natural pH level (7.00) of neutral water. So the water is alkaline in nature (Primary Survey, 2018).

5.3 Development of Brick Kilns

Development of a number of brick kiln units has deteriorated the air, water and soil quality of the area in various ways. Being a booming industry with the immense potentiality of employment generation [119], the brick kiln units have adversely affected the physical environment as well as the health of the biotic communities of the lake including the nearby human being. It has posed immense disturbance to damage the ecosystem [120], reduce soil fertility and productivity by extraction of top alluvial layer, reduction of atmospheric visibility, drying up of the groundwater sources and deterioration of land quality [121].

Mandal et al.; JGEESI, 16(4): 1-24, 2018; Article no.JGEESI.43229

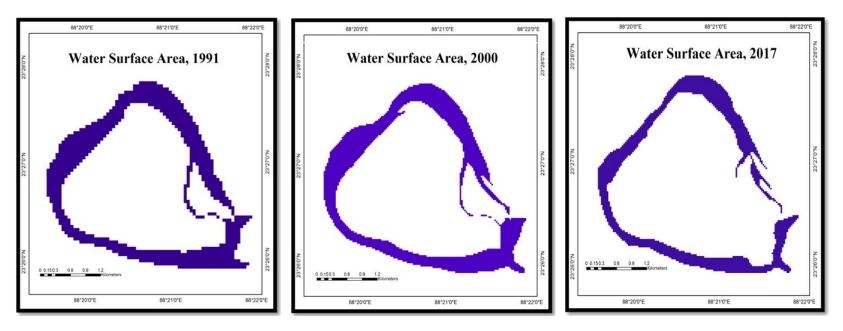


Fig. 6. Reduction in Areal of Purbasthali Oxbow Lake, 1991-2017




Plate 1. Agriculture on and around the bank A. Agricultural expansion towards the lake; B. Use of bank area as seed bed




Plate 2. Different Types of Pollution and its Sources in and around the Lake A. Eutrophication; B. Pollution from Brick Kiln; C. Disposal of waste in the lake D. Burning of Waste at the bank: Deteriorate the air quality makes unhealthy for birds

Turbidity Zones		Area (%)	
	1991	2000	2017
Low Turbidity	14.51	4.17	3.96
Moderate Turbidity	68.56	80.71	78.71

Table 5. Variations in Turbidity Area, 1991-2017

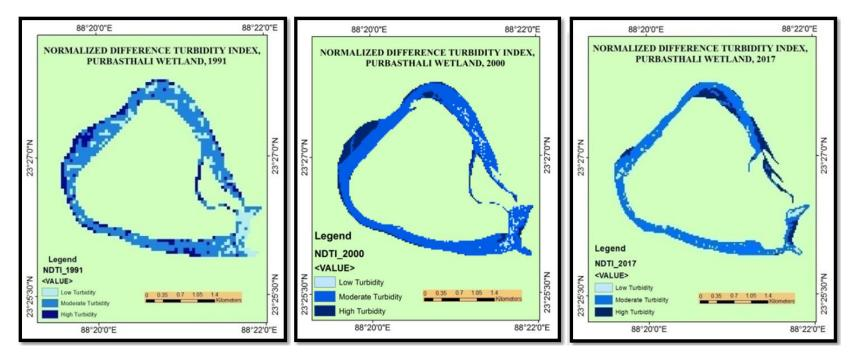


Fig. 7. Temporal Variations of Turbidity Zones

Brick fields are mostly established on the banks of the river and fertile agricultural land as it needs clayey, silty, and good textured loamy soil to make bricks [121]. The fertile alluvial tract of the Gangetic plain provides a favourable condition for the development of brickfields. Four brick kilns have been developed along the bank areas of the Purbasthali Oxbow Lake depending upon the thick alluvial deposits of the river Bhagirathi in the region (Fig. 8). Development of such brick kilns now exhibits an additional threat on the biodiversity of the oxbow lake. The establishment of such brick kilns has affected the physico-chemical parameters of the water of the lake effective upon the biotic resources. In addition, as brick kiln industries accelerate land erosion, increase temperature of the adjacent areas, produce high volume of flying ash, they have affected the agricultural productivity of the surrounding fertile tracts too [119].

5.4 Illegal Hunting and Trapping of Birds

Various studies have elaborated the affects of hunting and trapping of water birds [122,123, 124,125]. Flegg [126] has found that irrespective of the effect of changing natural factors, (like climate), changes in bird populations and their distribution has also been influenced by the impact of other than natural factors. Hunting can potentially influence the demographic parameters such as population size, age composition, sexratio, behaviour, distribution, movement and future reproduction of natural populations of birds [127,128,129,130,131]. Hunting of water birds have now become extensive throughout the Northern Hemisphere and may have a considerable impact on population and distribution of some species [122,132]. Hunting has exerted considerable pressure on wildlife that leads to population decline and thus it has become instrumental to biodiversity loss [133]. Hunting has become an important mortality factor for many migratory and resident bird species in Europe [134]. Numerous studies [135,136,137] have found that hunting and trapping of several bird species (such as Skylark, Lapwing, Curlew, Black tailed Godwit, Taiga Bean Goose, Garganey, Pintail, Snipe, Quail or Turtle Dove etc) has reduced their population to an alarming number in past few decades and has accelerated the decline of a number of species with hostile conservation status [134]. Benítez-López et al. [133] have estimated that birds' population has declined by more than 50% in hunted areas compared to the restricted areas across the tropics especially the areas of greater accessibility to urban areas. At present, illegal hunting of the migratory birds has become a live threat to the avian fauna of the lake. In absence of proper monitoring system of the migratory birds, hunting and trapping activities have been increased in past few years. Some of the local people have also been engaged in trapping of the birds for additional earnings. The impact of illegal hunting and trapping on the migratory bird species has been clearly witnessed in the area. But, due to the inadequacy of proper record, it is hard to quantify the magnitude of the loss of migratory birds by such activities. The issue has been highlighted in the local esteemed dailies [138] but has failed to gain proper attention of the authorities. Recently, the Forest Department of West Bengal has launched intense public awareness campaign in association with several Non-Government Organizations to protect the migratory birds from the greed of hunters [139].

6. IMPACT OF HUMAN INTERVENTION ON BIOTIC COMMUNITY

Worldwide loss and degradation of wetlands certainly have affected the birds' population [24]. Multipurpose use of the lake by local people has resulted in the degradation of the lacustrine ecosystem. Extension of agricultural activity in the transitional areas by clearing out the indigenous plants has affected the floral diversity as well as destroyed the natural habitat and the ecological niche of the avian fauna, especially of the waders. Flooding in each year augments the soil fertility of the transitional zones (the bank area) of the wetland. Thus human communities always look for the bank area for better agricultural practices. At the same time, the wader species prefer to live in bank areas and wade in this transitional zone of wetland in search of food. Thus the ecotone region of the lake has become a zone of conflict between the human society and the biotic communities of the lake ecosystem. The natural habitats of the avian species are being eliminated at an alarming rate globally due to extended human intervention [140,141,142]. Ganguly [101] has recorded a gradual decrease in the population of 14 migratory bird species in the Purbasthali Lake from 2004 to 2010.



Fig. 8. Location of the brick kilns near the Purbasthali wetland Source: Google image, 03.04.2018

The abundance of 20 bird species has been grouped into two on the basis of their habitat. The data of 10 most common birds found in open water and another 10 most common birds found in water edge areas in the year 2013, 2014, 2016, 2017 and 2018 have been selected to examine the variability of the birds according to their habitat location. The CV for the birds found in water edge areas (157.64%) is much higher than the birds live in open water (51.68%) (Table 6) that indicates the regularity of diving birds as they have received lesser disturbances from a human being compared to the birds live in bank areas. The invasion of human activity in the bank areas has played a crucial role in the higher variability of wader birds. Decrease in biological diversity, especially decline in migratory bird population and the productivity of fish and other fauna, are some of the obvious results of degradation of wetland associated with

deterioration of water quality, sedimentation, shrinkage of areas etc. [143,144,145,146]. Water birds are inseparable from wetlands [147] and the density and diversity of the water birds (both resident and migratory) depend on the physico-chemical condition of water of the wetland [148]. As the abundance of avian fauna indicates the healthy status of the system and habitat of wetland, high variability of wader birds indicates that the Purbasthali Lake is getting degraded.

It can be concluded that these interventions seriously damage the lake ecosystem whether they are visible or invisible. The comprehensive effects of degradation on biota are feebly known, but it is clear that biodiversity has been definitely affected [149,150]. The magnitude of decline has been increased when disturbances are more frequent and work in combination [30].

SL.	Name		Bird	s found at (Open Water		Mean
no		2013	2014	2016	2017	2018	
1	Lesser Whistling Duck	4500	1452	3550	2921	3740	3232.6
2	Ferrigenous Pochard	3000	60	8	12	12	618.4
3	Gadwal	270	360	300	538	488	391.2
4	Red-Crested Pochard	10	380	240	307	302	247.8
5	Northern Pintail	350	68	30	74	32	110.8
6	Little Grebes	150	62	118	73	130	106.6
7	Cotton Pygmy Goose	50	71	110	110	145	97.2
8	Ruddy Shelduck	14	331	5	10	120	96
9	Little Cormorent	50	79	80	114	59	76.4
10	Garganey	25	56	22	50	160	62.6
	× ž					Mean	503.96
						SD	975.18
						CV (%)	51.68
SL.	Name		Bird	s found in \	Nater Edge	.	Mean
no		2013	2014	2016	2017	2018	_
1	Pheasant Tailed	250	38	120	31	145	116.8
	Jacana						
2	Purple Swamphen	250	72	55	77	94	109.6
3	Indian Pond Heron	120	2	75	75	103	75
4	Common Sandpiper	50	16	65	3	38	34.4
5	Great Egret	35	13	20	5	25	19.6
6	Little Egret	35	13	180	15	87	66
7	Intermediate Egret	8	71	180	16	31	61.2
8	Bronzed-winged	50	35	50	28	55	43.6
	Jacana						
9	Moorhen	25	4	72	71	34	41.2
10	Night Heron	2	2	7	5	7	4.6
						Mean	57.2
						SD	36.29
						CV (%)	157.64

Table 6. Trends and pattern of 20 common water birds at Purbasthali wetland

Source: The Junglees; Computed by the authors

7. PROSPECTS OF THE WETLAND SERVICES

Changes in the status, composition and functions of the existing wetlands will certainly bring some obvious changes in the availability of wetlandrelated resources and services that will definitely enhance the vulnerability of biotic communities (including human) dependent on wetlands [151,8].

SWOT analysis is elaborated in the present context to examine the strengths and weaknesses of the area based on wetland and future opportunities and threats which may arise. Emphasis on the existing strengths may make the wetland ecosystem able to combat future threats and better use of the opportunities. The Strengths (S), Weaknesses (W), Opportunities (O) and Threats (T) are derived from field survey through direct interction with the respondents in which they were asked to put tick mark on some options given in each category. Various options for each group of S,W,O and T have been generated. SWOT matrix (Table 5) have resulted four strategic alternatives with an aim that the positive aspects (S and O) needs to be maximised and negative aspects (W and T) be minimised.

The four alternatives are as follows (Table 7):

Alternative 1- Ecotourism based on migratory birds

Alternative 2- Use of the wetland as commercial fishing ground

Alternative 3- Optimum number of birds, protection measures will reduce the hunting

Alternative 4- Agricultural advancement (regular replacement of excess silt will profit bank cultivation).

Internal Factor	Strength (S)	Weakness (W)		
External Factors	S1Migratory Birds S2- Enriched biodiversity S3- Easily accessible S4-Pleasant Climatic Condition S5- Socio-political stability	W1-Inundation during monsoon. W2- Absence of Industry/Less Infrastructural development W3- Less Socio-economic development W4- Reclamation of wetland W4- Siltation		
Opportunities	Mitigation strategy from SO matrix	Mitigation strategy from WO matrix		
O1- Ecotourism by means of bird sanctuary	matrix	matrix		
O2- fishing	Alternative 1- Ecotourism	Alternative 2-The wetland can		
O3- Opportunity of	based on migratory birds	be used as commercial fishing		
Agricultural Advancement		ground		
Threats	Mitigation strategies from ST	Mitigation strategy from WT		
T1- Negligence of Govt.	matrix	matrix		
T2- Improper use of water				
and Pollution from bird	Alternative 3- Optimum number	Alternative 4- Agricultural		
watchers	of birds, protection measures	advancement (regular		
T3- Hunting	will reduce the hunting	replacement of excess silt will		
T4- Bank Cultivation		profit bank cultivation)		

Table 7. SOWT Matrix

The 4th alternative can further damage the lake ecosystem as already agricultural activities in and around the wetland have become threats and more over this is defensive strategy as it is generated through combination of weakness and threats and thus needs to be avoided. Alternative 1 and 3 stand for conservation of the wetland in a sustainable manner. Already, this place has witnessed arrival of enormous bird watcher during winter. Conservation policy of the wetland ecosystem and ecotourism will certainly enrich the local economy. Ecotourism in the area may encourage the development of tourism industry and associated sectors. Mass awareness will lessen the trend of hunting of migratory birds in near future. One shortcoming of this approach is the seasonality. As the migratory birds come only in winter (November to February) there should be another strategy for the development. In that case integration of Alternative 1 and 2 will be best possible combination for solution. Commercial fishing during monsoon, premonsoon and post-monsoon along with bird watching will help the local economy. Proper conservation policy can make the region one of India's best birds' sanctuaries.

8. CONCLUSION

It is clear from the overall discussion that human intervention has affected the physical health as well as the biotic resources of the ecosystem of the Purbasthali Lake. It has often been misused that has deteriorated of the water quality as well as reduced its economic, ecological, cultural and recreational values. The oxbow lakes should be managed in such a scientific and systematic way that it may become the paradise of biodiversity, ground water recharge zone, enriched fishing ground, source of irrigation and a resource pool for mankind. Degradation of the wetland affects the economy and well-being of wetlanddependent communities of the nearby villages along with significant loss of biodiversity. SWOT analysis has identified the best possible alternatives for the development of the region based on ecotourism. Involvement of local people in this regard will keep wetland ecosystem living by reducing the degree of intervention. Nevertheless, the protection and restoration of the Purbasthali oxbow lake are essential for its future sustainability and the overall well-being of the nearby societies.

ACKNOWLEDGEMENT

Authors have gratefully acknowledged the help extended by Mr. Raja Chatterjee, Secretary of 'The *Junglees*' (NGO) during the field observation. Besides, the cooperation of the local stakeholders is highly appreciated.

COMPETING INTERESTS

Authors have declared that no competing interests exist.

REFERENCES

- Clarkson BR, Ausseil AE, Gerbeaux P. Wetland ecosystem services. In Dymond JR (ed.) Ecosystem services in New Zealand - Conditions and Trends. Lincoln, New Zealand Manaaki Whenua Press; 2013.
- Niering W. Wetlands. New York: Knopf; 1985.
- Matthews E, Fung I. Methane Emissions from Natural Wetlands: Global Distribution, Area, and Environmental Characteristics of Sources. Global Biogeochemical Cycles, Acreman. 1987;1:61–86.
- Finlayson CM, Davidson NC, Spiers AG, Stevenson NJ. Global wetland inventory current status and future priorities. Marine and Freshwater Research. 1999;50:717– 727.
- Barbier EB. Wetlands as natural assets. Hydrological Sciences Journal. 2011;56(8): 1360–1373.
- Barbier EB, Acreman M, Knowler D. Economic valuation of wetlands: A guide for policy makers and planners. Ramsar Convention Bureau Switzerland; 1997.
- 7. Emerton L, Bos E. Value counting ecosystems as an economic part of water. Gland, Switzerland: IUCN; 2004.
- Turner RK, Georgiou S, Fisher B. Valuation of Ecosystem Services: The Case of Multifunctional-Wetlands. London UK: Earthscan Publications; 2008.
- Fischer B, Turner RK, Morling P. Defining and Classifying Ecosystem Services for Decision Making. Ecological Economics. 2009;68:643–653. DOI: 10.1061/j.ecolecon.2008.09.014
- 10. Industrial Economics Incorporated. Economic Valuation of Wetland Ecosystem Services in Delaware; 2011.
- Ward JV, Tockner K, Schiemer F. Biodiversity of Floodplain River Ecosystems: Ecotones and connectivity. Regulated Rivers-Research & Management. 1999;15(1-3):125-139.
- Stella J, Hayden M, Battles J, Piegay H, Dufour S, Fremier AK. The Role of Abandoned Channels as Refugia for Sustaining Pioneer Riparian Forest

Ecosystems. Ecosystems. 2011;14(5): 776-790.

- Buckton S. Managing wetlands for sustainable livelihoods at Koshi Tappu. Danphe. 2007;16(1):12–13.
- 14. Mitsh WJ, Gosselink JG. Wetlands. New York: Van Nostrand Reinhold; 1993.
- 15. Garg JK. Wetland assessment, monitoring and management in India using geospatial techniques. Journal of Environmental Management. 2015;148:112-123.
- Gopal B, Sah M. Conservation and Management of Rivers in India: Case-Study of the River Yamuna. Environmental Conservation. 1993;20(3):243–254.
- 17. Ward JV, Stanford JA. Ecological connectivity in alluvial river ecosystems and its disruption by flow regulation. Regulated Rivers: Research & Management. 1995;11:105-119.
- Chen ZX, Zhang XS. Value of chinese ecosystem benefits. Chinese Science Bulletin. 2001;45:17–18.
- Chen YY, Lu XG. Wetland functions and wetland science research direction. Wetland Science. 2003;1:7–10.
- 20. Vitouesk PM, Mooney HA, Lubchenco J, Melillo JM. Human domination of Earth's ecosystem. Science. 1997;227:494–499.
- Ravenga C, Brunner J, Henninger N, Kassem K, Payne R. Pilot analysis of global ecosystems. Freshwater Systems World Resources Institute, Washington DC; 2000.
- 22. International Union for Conservation of Nature (IUCN). Guidelines for Aid Agencies for Improved Conservation and Sustainable Use of Tropical and Sub-Tropical Wetlands. The Organisation for Economic Co-operation and Development (OECD), Paris; 1996.
- 23. Fraser LH, Keddy PA. The World's largest wetlands: Ecology and conservation. Cambridge: Cambridge University Press; 2005.
- 24. Ma Z, Cai Y, Li B, Chen J. Managing Wetland Habitats for Waterbirds: An International Perspective. Wetlands. 2010; 30:15–27.

DOI: 10.1007/s13157-009-0001-6

 Turner RK, van den Bergh JCJM, SÖderqvist T, Barendregt A, Straaten Jan van der, Maltby E, Ierland, EC van. Ecological-economic analysis of wetlands: Scientific integration for management and policy. Ecological Economics. 2000;35: 7–23.

- 26. National Research Council. Compensating for Wetland Losses under the Clean Water Act. Washington DC, National Academy Press; 2001.
- 27. TEEB. The Economics of ecosystems and biodiversity for water and wetlands. London and Brussels, Institute for European Environmental Policy (IEEP) & Ramsar Secretariat; 2013.
- Das TK, Moitra B, Raichaudhuri A, Jash T, Ghosh S, Mukherjee A. Degradation of Water Bodies and Wetlands In West Bengal: Interaction with Economic Development. EERC Working Paper Series: WB-3, Jadavpur University, Kolkata; 2000.
- Biswas Roy M, Chatterjee D, Mukherjee T, Roy PK. Environmental threat to wetland bio-diversity on migratory bird: A case study of Peri-Urban area of West Bengal. Asian Journal of Current Research. 2016; 1(1):30-38.
- Zedler JB, Kercher S. Wetland resources: Status, trends, ecosystem services, and restorability. Annual Review of Environment and Resources. 2005;30:39– 74.
 POI:10.1146/enpuroy.energy 20.050504.1

DOI:10.1146/annurev.energy.30.050504.1 44248

- 31. Ministry of Environment and Forests. National Wetland Conservation Programme Guidelines for Conservation and Management of Wetlands in India. New Delhi: Conservation and Survey Division, Government of India; 2009.
- 32. Baral HS, Inskipp C. Important Bird Areas in Nepal: Key Sites for Conservation. Kathmandu, Nepal and Cambridge, UK. Bird Conservation Nepal and Bird Life International; 2005.
- Kafle G, Cotton M, Chaudhary JR, Pariyar H, Adhikari H, Bohora SB, Chaudhary UK, Ram A, Regmi B. Status of and Threats to Water Birds of Rupa Lake, Pokhara, Nepal. Journal of Wetlands Ecology. 2008; 1(1):9–12.
- Manral U, Raha A, Solanki R, Hussain SA, Babu MM, Mohan D, Veeraswami GG, Sivakumar K, Talukdar G. Plant species of Okhla bird sanctuary: A wetland of Upper Gangetic Plains, India. Check List. 2013; 9(2):263–274.
- Deepa RS, Ramachandra TV. Impact of Urbanization in the Interconnectivity of Wetlands. In Proceedings of National Symposium on 'Remote Sensing Applications for Natural Resource:

Retrospective and Perspective' (XIX-XXI, 1999) Bangalore: Indian Society of Remote Sensing; 1999.

- Mukherjee S. Economic Valuation of a Wetland in West Bengal, India. International Water Management Institute (IWMI)-TATA Water Policy Research Program Seventh Annual Partners' Meet 1, MPRA:254-266; 2008.
- Mandal MH. Environmental Importance of Palaeochannel: A Study on Purbasthali Oxbow Lake. Unpublished M. Phil. Dissertation, Department of Geography, the University of Burdwan; 2017.
- Ambastha K, Hussain SA, Badola R. Social and Economic Considerations in Conserving Wetlands of Indo-Gangetic Plains: A Case Study of Kabartal Wetland, India. Environmentalist. 2007;27:261– 273.

DOI: 10.1007/s10669-007-9003-1

- 39. Rudra K. Banglar Nadikatha. Kolkata: Sahitya Samsad; 2008.
- 40. TARU. Environmental and Social Safeguards, and Planning in Panchayati Raj Institutions: Capacity Assessment and Management Plans. Environmental and Social Safeguards and Management Framework. 2010;1.
- 41. Ramsar Convention Secretariat. The Ramsar Convention Manual: A Guide to the Convention on Wetlands (Ramsar, Iran, 1971), 6th ed. Ramsar Convention Secretariat, Gland. SwitzerInd; 2013.
- Ganesan L, Khan RA. Studies on the Ecology of Zooplankton in a Floodplain Wetland of West Bengal, India. In Sengupta, M. and Dalwani, R. (Eds.). Proceedings of Taal 2007: The 12th World Lake Conference. 2008;67-73.
- Hardy AR, Stanley PI, Greeing SPW. Birds as Indicator of the Intensity of Use of Agricultural Pesticide in UK. In A.W. Diamond and F.N. Falion (Eds.). The Value of Birds : 119-121 (Technical Publication); 1987.
- 44. Blair RB. Birds and Butterflies along an Urban Gradient: Surrogate Taxa for Assessing Biodiversity? Ecological Applications. 1999;9:64-170.
- 45. Joshi PS. An annotated checklist of aquatic avifauna of Rajura, Godada and Dhanora lakes of Buldhana District (MS.) India. Science Research Reporter. 2012; 2(1):30-33.
- 46. Puri SD, Virani RS. Avifaunal Diversity from Khairbandha Lake in Gondia District,

Maharashtra State, India. Bioscience Discovery. 2016;7(2):140-146.

- Lodhi RK, Rao RJ. Status of Avian Diversity and Their Population in Samoha Dam District Shivpuri, Madhya Pradesh. Octa Journal of Environmental Research. 2017;5(3):162-168.
- Turner WR. Citywide biological monitoring as a tool for ecology and conservation in urban landscapes: The case of the Tucson Bird Count. Landscape and Urban Planning. 2003;65:149-166.
- 49. Torre-Cuadros MDLAL, Herrando-Perez S, Young KR. Diversity and Structure Pattern for Tropical Montane and Permontane forests of Central Peru, with an Assessment of the use of Higher-taxon Surrogacy. Biodiversity and Conservation. 2007;16:2965-2988.
- Lacaux JP, Tourre YM, Vignolles C, Ndione JA, Lafaye M. Classification of ponds from high-spatial resolution remote sensing: Application to rift valley fever epidemics in Senegal. Remote Sensing of Environment. 2007;106:66–74.
- 51. Somvanshi S, Kunwar P, Singh NB, Kachhwaha TS. Water Turbidity Assessment in Part of Gomti River Using High Resolution Google Earth's Quickbird Satellite Data. Geospatial World Forum: Hyderabad, India; 2011.
- 52. Valentin EK. SWOT Analysis from a resource-based view. Journal of Marketing Theory and Practice. 2001;9(2):54-69.
- 53. Kajanus M, Kangasb J, Kurttilac M. The use of value focused thinking and the SWOT hybrid method in tourism management. Tourism Management. 2004;25:499–506.
- Görener A, Toker K, Uluçay K. Application of combined SWOT and AHP: A case study for a manufacturing firm. Procedia -Social and Behavioral Sciences. 2012; 58:1525–1534.
- Thamrin H, Pamungkas EW. A Rule Based SWOT Analysis Application: A Case Study for Indonesian Higher Education Institution. Procedia Computer Science. 2017;116: 144–150.
- 56. Coetzee JH, Middelmann MC. SWOT analysis of the Fynbos industry in South Africa with special reference to research. ACTA Horticulturae. 1997;453: 145–152.
- 57. Kajanus M, Leskinen P, Kuttila M, Kangas J. Making use of MCDS methods in SWOT analysis-lessons learnt in strategic

natural resources management. Policy Economics. 2012;20:1–9.

- Kotler P. Marketing management: Analysis, planning, implementation, and control. Prentice-Hall International Edition; 1988.
- 59. Wheelen TL, Hunger JD. Strategic Management and Business Policy, Addison Wesley Reading MA; 1995.
- 60. Ghazinoory A, Zadeh E, Memariani A. Fuzzy SWOT analysis. Journal of Intelligent and Fuzzy Systems. 2007;18: 99–108.
- 61. Kurttilaa M, Pesonena UM, Kangasb J, Kajanus M. Utilizing the analytic hierarchy process AHP in SWOT analysis: A hybrid method and its application to a forestcertification case. Forest Policy and Economics. 2000;1:41-52.
- Kaygın AD, Ongun U, Gövdere B. Burdur İli Turizm Stratejisinin Belirlenmesi: SWOT-AHP Uygulaması. Eskişehir Osmangazi Üniversitesi İİBF Dergisi. 2016;11(1):157– 185.
- Islam MN, Kitazawa D, Mannan MA, Islam MS, Tamanna S, Islam MN. Modeling alternative mitigation strategies of salinity Intrusionon Food Production by Integrating SWOT and TEAM decision models. Modeling Earth System and Environment. 2015;1(12).
- Bandyopadhyay S, Kar NS, Das S, Sen J. River systems and water resources of West Bengal: A review. Geological Society of India (Special Pub.). 2014;3: 63–84.
- Sinha R, Ghosh S. Understanding dynamics of large rivers aided by satellite remote sensing: A case study from lower Ganga Plains, India. Geocarto Int. 2012; 27(3):207-219.
- Guchhait SK, Islam A, Ghosh S, Das BC, Maji NK. Role of hydrological regime and floodplain sediments in channel instability of the Bhagirathi River, Ganga-Brahmaputra Delta, India. Physical Geography; 2016. DOI: 10.1080/02723646.2016.1230986
- 67. Parua PK. The Ganga: water use in the indian subcontinent. Springer Water Science and Technology Library, Netherlands; 2009.
- 68. Islam A, Guchhait SK. Search for social justice for the victims of erosion hazard along the banks of river Bhagirathi by hydraulic control: A case study of West

Bengal, India. Environment Development and Sustainability; 2015.

DOI: 10.1007/s10668-015-9739-6

- 69. Basu SR. Recent findings on the river dynamics of Bengal: Post-Farakka Condition of the Off-Take and Bank Erosion of the River Bhagirathi-Hugli. Geographical Review of India. 2005;67: 315–346.
- 70. Rudra K. Dynamics of the Ganga in West Bengal, India (1764-2007) Implications for Science-Policy Interaction. Quaternary International. 2010;227:161-169.
- 71. Rudra K. Changing river courses in the western part of the Ganga-Brahmaputra delta. Geomorphology. 2014;227:87–100.
- 72. Dise NB. Peat land response to global change. Science. 2009;326:810–811. DOI: 10.1007/s10669-007-9003-1
- 73. Acreman MC, Hollis GE (Eds). Water management and wetlands Sub-Saharan Africa. IUCN Switzerland; 1996.
- 74. Erwin KL. Wetlands and global climate change: The role of wetland restoration in a changing world. Wetlands Ecology and Management. 2009;17:71–84. DOI: 10.1007/s11273-008-9119-1
- 75. Costanza R, d'Arge R, de Groot R, Farber S, Grasso M, Hannon B, Limburg K, Naeem S, O'Neill RV, Paruelo J, Raskin RG, Sutton P, van den Belt M. The Value of the World's Ecosystem Services and Natural Capital. Nature. 1997;387:253– 260.
- 76. Bolund P, Hunhammar S. Ecosystem Services in Urban Areas. Ecological Economics. 1999;29:293–30170:155–173.
- Millennium Ecosystem Assessment (MEA). Ecosystems and Human Well-Being. Washington DC: Island Press; 2005.
- Maltby, E, Acreman MC. Ecosystem services of wetlands: Pathfinder for a new paradigm. Hydrological Sciences Journal. 2011;56(8):1341–1359.
- Greeson PE, Clark JR, Clark JE (eds.). Wetland Functions and Values: The State of Our Understanding. Minneapolis, MN: American Water Resource Association; 1979.
- Mitsch WJ. Energy Conservation through Interface Ecosystems. In: Rocco A, Fazzolare RA, Smith CB (Eds.) Energy Use Management (875-881) Proceedings of the International Conference, Oxford: Pergamon Press; 1977.

- Farber SJ, Costanza R. The economic value of wetland systems. Journal of Environment Management. 1987;25:149–156.
- Costanza R, Farber SC, Maxwell J. Valuation and management of wetland ecosystems. Ecological Economics. 1989; 1:335–361.
- 83. Turner K. Economics and wetland management. Ambio. 1991;20:59–63.
- Jansson M, Anderson R, Berggren H, Leonardson L. Wetlands and Lakes as Nitrogen Traps Ambio. 1994;23:320-325.
- Gren IM. Costs and benefits of restoring wetlands: Two Swedish case studies. Ecological Engineering. 1994;4:153–162.
- Gren IM, Folke C, Turner K, Batemen I. Primary and secondary values of wetland ecosystems. Environmental and Resource Economics. 1994;4:55–74.
- 87. Barbier EB. Valuing environmental functions: Tropical wetlands. Land Economics. 1994;70:155-173.
- Bell FW. The Economic value of saltwater marsh supporting marine recreational fishing in the South-Eastern United States. Ecological Economics. 1997;21:243–254.
- Tiner RW. Correlating Enhanced National Wetlands Inventory Data with Wetland Functions for Watershed Assessments: A Rationale for Northeastern U.S. Wetlands. U.S. Fish and Wildlife Service, National Wetlands Inventory Program; 2003.
- Tiner RW. Background on LLWW and preliminary wetland functional assessment. Memorandum for the Association for State Wetland Managers (ASWM); 2008.
- Ming J, Xian-guo L, Lin-shu X, Li-juand C, Shouzheng T. Flood mitigation benefit of wetland soil-a case study in Momoge National Nature Reserve in China. Ecological Economics. 2007;61:217-223.
- Costanza R, Pérez-Maqueo O, Martinez ML, Sutton P, Anderson SJ, Mulder K. The value of coastal wetlands for hurricane protection. AMBIO: A Journal of the Human Environment. 2008;37(4):241-248.
- Mitsch WJ, Gosselink JG, Anderson CJ, Zhang L. Wetland Ecosystems. Hoboken, N. J: John Wiley and Sons Inc.; 2009.
- 94. IPCC (International Panel on Climate Change). Climate change 1996-Impacts, Adaptations and Mitigation of Climate Change, Scientific Technical Analysis. Contribution of working group II to the second assessment report of the IPCC.

Cambridge University Press, Cambridge; 1996.

- Sahagian D, Melack J. Global wetland distribution and functional characterization: Trace gases and the hydrologic cycle. IGBP Report. 1998;46.
- 96. Ferrati R, Canziani GA, Moreno DR. Estero Del Ibera: Hydrometeorological and hydrological characterization. Ecological Modelling. 2005;186:3-15.
- Flight MJ, Paterson R, Doiron K, Polasky S. National Wetland Newsletter. Environmental Law Institute Washington DC, USA. 2012;34(5).
- Hollis GE, Thompson JR. Water resource developments and their hydrological impacts. In Hollis, GE, Adams WM, Aminu-Kano M (Eds.) The Hadejia–Nguru wetlands. IUCN Gland, Cambridge, UK; 1993.
- Hollis GE. Hydrological inputs to management policy for the Senegal River and its floodplain. In MC Acreman and GE Hollis (eds.) Water management and wetlands in Sub-Saharan Africa. Gland, Switzerland: IUCN: 155–184; 1996.
- 100. Koc J, Kobus S, Glińska-Lewczuk K. The significance of oxbow lakes for the ecosystem of afforested river valleys. Journal of Water and Land Development. 2009;13a:115–131.
- Ganguly S. Study of Food Habits of Migratory Water Birds of Some Selected Wetlands from Eastern India Species. 2015;13(39):23-25.
- 102. Ganguly S, Mukhopadhay AD. Distribution of migratory and resident water birds of some selected wetlands from Eastern India and their diversity analysis. Species. 2015; 12(32):17-23.
- 103. Deepak V, Ar. Development with an Ecological Perspective Focusing on Wetlands of Kadamakudy Panchayat, Kochi. International Conference on 'Emerging Trends in Engineering, Science and Technology' (ICETEST - 2015) Procedia Technology. 2016;24:1691–1698.
- 104. Taylor RD, Howard GW, Begg GW. Developing wetland inventories in Southern Africa: A review. Vegetatio. 1995; 118:57–79.
- 105. Frenken K, Mharapara I. Wetland Development and Management in Sadc Countries. Paper presented at the proceedings of a sub-regional workshop held in Harare, Zimbabwe, 19–23 Nov 2001; 2002.

- 106. Mwakubo SM, Obare GA. Vulnerability, livelihood assets and institutional dynamics in the management of wetlands in Lake Victoria Watershed Basin. Wetlands Ecology and Management. 2009;17(6): 613–626.
- 107. Das S, Behera B, Mishra A. Determinants of Household Use of Wetland Resources in West Bengal, India. Wetlands Ecology and Management; 2015. DOI: 10.1007/s11273-015-9420-8

 Pal S, Kar SK. A Journey toward Oxbow Lake Formation and Associated Change in Human Mosaic: Study on Kalindri River of Malda District. IOSR Journal of Humanities

- And Social Science. 2012;5(6):32-39.
 109. Tockner K, Stanford JA. Riverine flood plains: Present state and future trends. Environmental Conservation. 2002;29(3): 308–330.
- Amoros C, Bornette G. Connectivity and Biocomplexity in Waterbodies of Riverine Floodplains. Freshwater Biology. 2002; 47(4):761-776.
- 111. Chattopadhyay K. Environmental conservation and valuation of east Calcutta Wetlands. Wetlands and Biodiversity EERC Working Paper Series: WB-2; 2001.
- 112. Das S, Nandi AK. Ecology by Decentralized Economy: Case Study of a CPR. Proceeding of the National Seminar on 'Ecorestoration of Soil and Water Resources towards Efficient Crop Production' held at ATFTC (Lake Hall), Kalyani on June 6–7, 2007.
- 113. Mitsch WJ, Gosselink JG. Wetlands. New York: John Wiley and Sons Inc.; 2000.
- 114. Turner RK. Wetland Conservation: Economics and Ethics. In Collard D, Pearce D, Ulph D. (eds) Economics, Growth and Sustainable Environments. London: Palgrave Macmillan; 1988.
- 115. Brinson MM, Malvarez AI. Temperate freshwater wetlands: Types, status and threats. Environmental Conservation. 2002;29:115–133.
- 116. Moser M, Prentice C, Frazier S. A Global Overview of Wetland Loss and Degradation; 1996. Available:<u>http://www.ramsar.org/about</u> wetland loss.htm
- 117. Molnár Z. Types and Characteristics of the Oxbow-Lakes in Lower Tisza Valley -Classification from Landscape Planning Perspective. Landscape & Environment. 2013;7(1):19-25.

- 118. Zedler JB, Kercher S. Causes and consequences of invasive plants in wetlands: Opportunities, opportunists, and outcomes. Critical Reviews in Plant Sciences. 2004;23:431-452. DOI: 10.1080/07352680490514673
- 119. Patra P, Guray A, Ganguly S. A Study on Brick Kiln Industry in Pursura Block of Hooghly District, West Bengal. International Journal of Applied Research. 2015;1(9):95-99.
- 120. Jerin MF, Mondal SK, Sarkar BC, Rimi RH, Aktar S. Impacts of brick fields on environment and social economy at Bagatipara, Natore. Journal of Environment Science & Natural Resources. 2016;9(2):31-34.
- 121. Bisht G, Neupane S. Impact of Brick Kilns' Emission on Soil Quality of Agriculture Fields in the Vicinity of Selected Bhaktapur Area of Nepal. Applied and Environmental Soil Science; 2015. Article ID 409401. Available:<u>http://dx.doi.org/10.1155/2015/40</u> 9401
- Madsen J, Fox AD. Impacts of hunting disturbance on water birds - A review. Wildlife Biology. 1995;1:193–207.
- Gill JA, Sutherland WJ, Norris K. The consequences of human disturbance for estuarine birds. RSPB Conservation Review. 1998;12:67-72.
- 124. Gill JA. Approaches to Measuring the Effects of Human Disturbance on Birds. Ibis. 2007;149(Suppl. 1):9-14.
- 125. Dooley JL, Sanders TA, Doherty PF. Mallard response to experimental walk-in and shooting disturbance. Journal of Wildlife Management. 2010;74:1815-1824.
- 126. Flegg JJM. Bird Population and Distribution Changes and the Impact of Man, Bird Study. 1975;22(3):191-202. DOI: 10.1080/00063657509476463
- 127. Fox AD, Madsen J. Behavioural and distributional effects of hunting disturbance on water birds in Europe: Implications for refuge design. Journal of Applied Ecology. 1997;34:1–13.
- 128. Asmyhr L, Willebrand T, Hornell-Willebrand M. Successful adult willow grouse are exposed to increased harvest risk. Journal of Wildlife Management. 2012;76:940–943.
- 129. Juillet C, Choquet R, Gauthier G, Lefebvre J, Pradel R. Carry-over effects of spring hunt and climate on recruitment to the natal colony in a migratory species.

Journal of Applied Ecology. 2012;49: 1237–1246.

130. Sokos CK, Birtsas PK, Connelly JW, Papaspyropoulos KG. Hunting of migratory birds: Disturbance intolerant or harvest tolerant? Wildlife Biology. 2013;19(2):113-125.

Available:<u>http://www.bioone.org/doi/full/10.</u> 2981/12-032

- 131. Fox AD, Clausen KK, Dalby L, Christensen TK, Sunde P. Age-ratio bias among hunter-based surveys of Eurasian Wigeon Anas Penelope Based on Wing vs. Field Samples. Ibis. 2015;157:391–395.
- 132. Duncan RP, Blackburn TM, Worthy TH. Prehistoric bird extinctions and human hunting. Proceedings of the Royal Society Biological Sciences. 2002;269:517–521.
- Benítez-López A, Alkemade R, Schipper AM, Ingram DJ, Verweij PA, Eikelboom JAJ, Huijbregts MAJ. The impact of hunting on tropical mammal and bird populations. Science. 2017;356(6334): 180-183.

DOI: 10.1126/science.aaj1891

- Hirschfeld A, Heyd A. Mortality of migratory birds caused by hunting in Europe: Bag Statistics and Proposals for the Conservation of Birds and Animal Welfare. Ber. Vogelschutz. 2005;42:47-74.
- 135. Hagemeijer WJM, Blair MJ. The EBCC atlas of European breeding birds. Poyser London; 1997.
- Birdlife International. Birds in the European Union: A status assessment. Wageningen; 2004.
- 137. EU Commission. Report of the EU Conference '25 Years of the Birds Directive: Challenges for 25 Countries', published by the Ministry of Agriculture, Nature and Food-Quality of the Netherlands and the Directorate General for the Environment of the European Commission. Den Haag; 2005.
- 138. Kumar S. Chup Thakar Jo Nei, Chorashikar Chupite (in Bengali). Ei Samay. December 9; 2017. Available:http://www.epaper.eisamay.com
- 139. Ei Samay. Chupir Chare Pokkhikul Rokhay Prochar suru Korlo Bonodoptor (in Bengali). December 13; 2017. Available:http://www.epaper.eisamay.com
- 140. Manakadan R, Daniel JC, Bhopale N. Birds of the Indian Subcontinent: A Field Guide. Mumbai: Bombay Natural History Society. 2011;409.

- Bhadja P, Vaghela A. Study on avifaunal diversity from two freshwater reservoirs of Rajkot, Gujarat, India. International Journal of Research in Zoology. 2013;3(2):16-20.
- 142. Ghosh K. Avian diversity and species richness in Khanyan and Adjoining Areas of Hooghly District, West Bengal. International Journal of Fauna and Biological Studies. 2016;3(3):119-126.
- 143. Connell JH. Diversity in tropical rain forests and coral reefs. Science. 1978;199:1302– 1310.
- 144. Huston MA. Biological diversity: The coexistence of species on changing landscapes. Cambridge, UK: Cambridge University Press; 1994.
- 145. Noss RS. Conservation of Biodiversity at the Landscape Scale. In: Szaro RC Johnston DW (Eds.) Bio-diversity in Managed Landscapes: Theory and Practice, New York, USA: Oxford. 1996; 574–589.
- 146. Brooks ML, Berry KH. Dominance and Environmental Correlates of Alien Annual Plants in the Mojave Desert, USA. Journal of Arid Environment. 2006;67:100–124.

- 147. Grimmett R. Inskipp T. Birds of Southern India. Om Books International New Delhi, India; 2007.
- 148. Mazumdar S. Composition of Avian Communities in a Human-modified Wetland Okhla Bird Sanctuary, India: with Notes on Conservation Initiatives. Proceeding of the Zoological Society; 2017. DOI: 10.1007/s12595-017-0239-6

 Norris RH, Liston P, Davies N, Coysh J, Dyer F. Snapshot of the Murray-Darling Basin River Condition. CSIRO Land Water Rep. to Murray Darling Basin Comm. Canberra, Australia; 2001.

- Ladhar SS. Status of Ecological Health of Wetlands in Punjab, India. Aquatic Ecosystem Health Management. 2002;5: 457–465.
- 151. Sen S. Management Guidelines for Wise Use of Freshwater Wetlands: A Community Based Approach for Selected Wetlands of West Bengal. Unpublished Ph. D. thesis, Indian Institute of Technology, Kharagpur; 2007.

© 2018 Mandal et al.; This is an Open Access article distributed under the terms of the Creative Commons Attribution License (http://creativecommons.org/licenses/by/4.0), which permits unrestricted use, distribution, and reproduction in any medium, provided the original work is properly cited.

Peer-review history: The peer review history for this paper can be accessed here: http://www.sciencedomain.org/review-history/25853